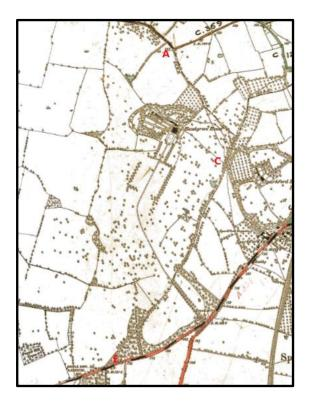
## **Highway Authority Road Records**

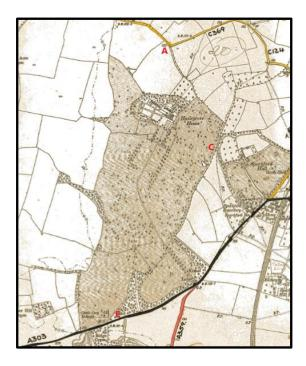
Source: Somerset County Council



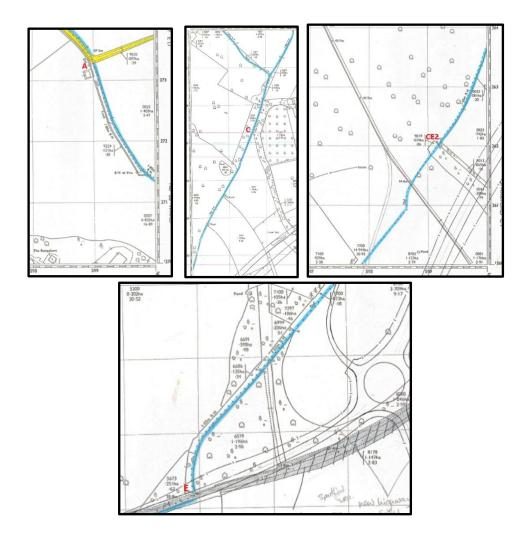
1929 Handover map, red letters added for reference



1930s road records, red letters added for reference



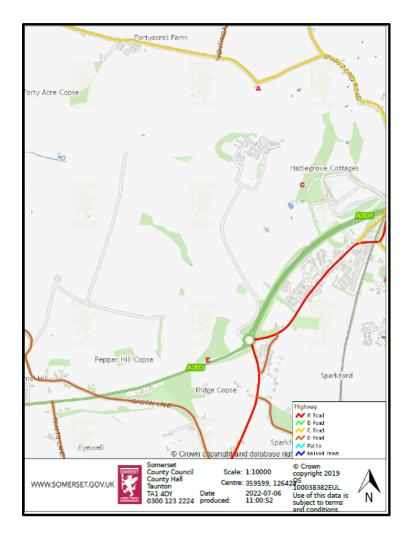
1950s road records, red letters added for reference



1970s road records, red letters added for reference

KEY		
MOTORWAY	DARK BLUE	
TRUNK ROAD	BLACK	_
CLASS I	SCARLET RED	
CLASS II	GRASS GREEN	
CLASSIFIED UN-NUMBERED	LEMON YELLOW	
UNCLASSIFIED	TERRACOTTA	
DEFINITIVE FOOTPATH	PURPLE	
DEFINITIVE BRIDLEWAY	TRUE GREEN	
URBAN FOOTPATH	ULTRAMARINE BLUE	_
R.U.P.P.S (B.O.A.T.S/C.R.F.)	TRUE GREEN	
COUNTY/PARISH BOUNDARY	SKY BLUE	
DIVISIONAL BOUNDARY	DUNG	
DISTRICT BOUNDARY	GREY	
EXCEPTED AREA	PINK	

## 1970s road records key



Modern road records, red letters added for reference